

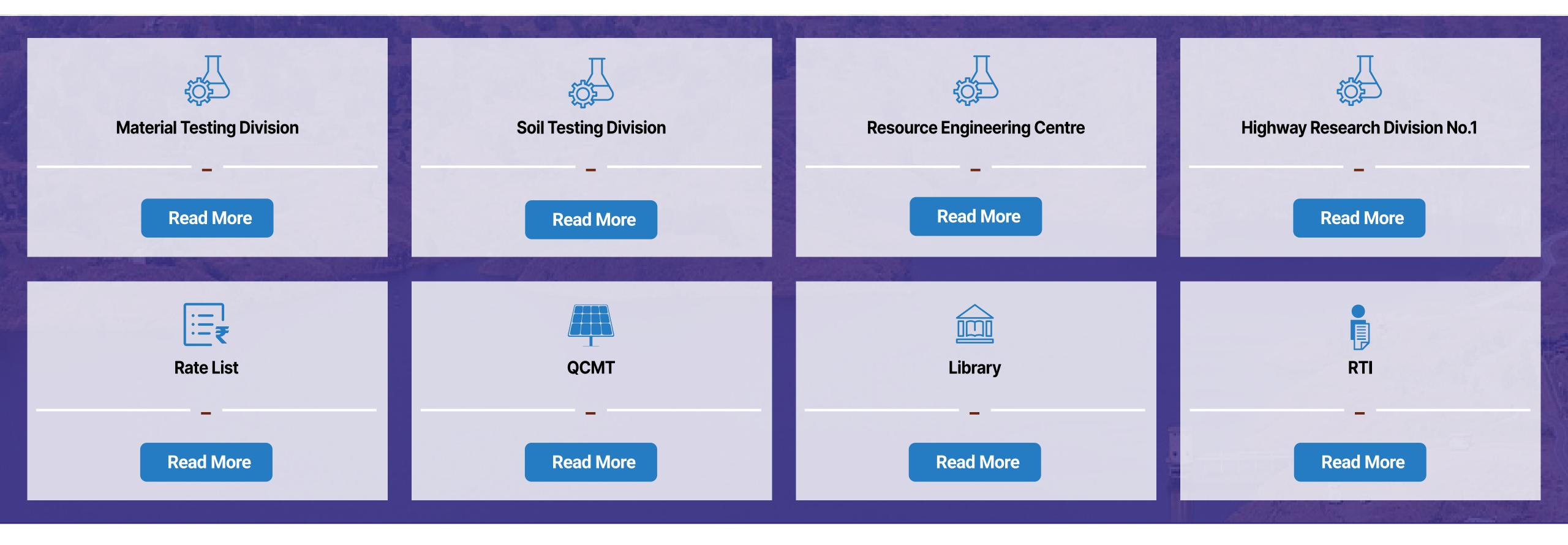
## **About Meri**

Maharashtra Engineering Resarch institute capacity assesment of the Reservoirs, crop identification and mapping, Land use Land cover mapping Green cover mapping by remote sensing Techniques and GPS and DGPS Technique for Capacity assesment of Reservoirs. Works of tesing of Civil Engineering Materials and Suggestion of Remedical Measures to Field lavel Problems of Resources Department and Public Works Department.



#### Read More









Lorem ipsum dolor sit amet, consectetuer adipiscing elit, sed diam nonummy nibh euismod tincidunt ut laoreet dolore magna ali



99

Lorem ipsum dolor sit amet, consectetuer adipiscing elit, sed diam nonummy nibh euismod tincidunt ut laoreet dolore magna ali



25

Jan

# LATEST NEWS

24 Oct

Lorem ipsum dolor sit amet, consectetuer adipiscing elit, sed diam nonummy nibh euismod



Lorem ipsum dolor sit amet, consectetuer adipiscing elit, sed diam nonummy nibh euismod



Lorem ipsum dolor sit amet, consectetuer adipiscing elit, sed diam nonummy nibh euismod

**QUICK LINKS** 

**9**9

**9**9








99





77



## Contact Us

#### **Photo/Vedio Gallery**





>

>

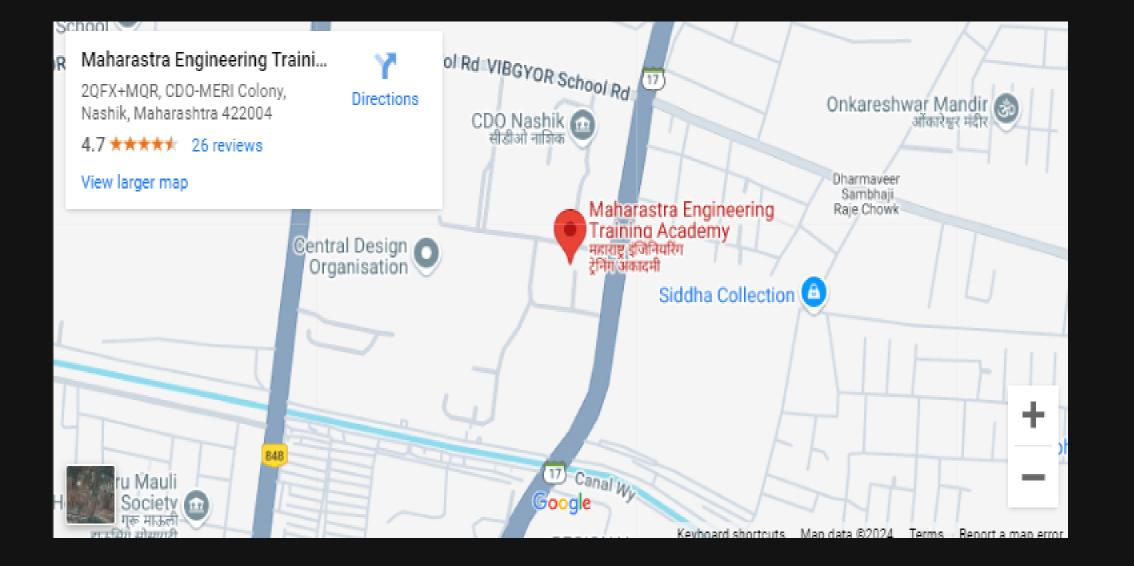
>

>

>

>

>



### LOCATE YOUR OFFICE Maharashtra Engineering Research Institute • ADDRESS Dindori Road, beside CDO MERI Colony, Nashik, Maharashtra 422004 PHONE **%** 91-253 253 0793 (Support Line) $\times$ EMAIL xyz@merinasik.com FAX P

# **Privacy Policy** Disclaimer **Terms & Conditions** Feedback Help Policies Site Map

| Last Reviewed: 03-09-2024 | Visitor Counter: 1041952555 | Total Visitors: 1041952555 |
|---------------------------|-----------------------------|----------------------------|
|                           | GIGW UC W3C css             |                            |

www.mahahp.gov.in